

Project Update

April 18th, 2024













New Staff: Annie Theoret



- Diploma in business administration
- Back home after seven years living in Alberta
- Excited for the new opportunity at SNC as an Approvals and Administrative Assistant



New Staff: Kenneth Omenogor



- B.A.Sc. in Civil Engineering (Geo-Structural)
- M.A.Sc. in Geotechnical and Geo-environmental Engineering
- Over 6 years of experience in engineering consulting
- Enjoy playing sports, and participating in outdoor activities
- Excited to be part of the engineering team



Municipal Information Day (MID)



2024 Municipal Information Day (MID) SNC Office

- Showcase programs, services, and partnerships at work
- Over 60 Municipal attendees
- Opportunity to network with municipal partners



Septic Spring Events Summary



2024 Annual Septic Meeting, SNC Office, Finch

- Six events in February and March
 - Education and communication focus for residents, contractors, municipal partners
- Annual Septic Meeting
 - Over 80 participants
 - Provided updates, clarifications, and networking opportunity



Inaugural Watershed Committee Meeting



April 17th, 2024 Watershed Advisory Committee Meeting SNC Office



Community Clean-Ups



- Eco-East/SNC Earth Day Clean-up
 - April 20th at W.E. Burton CA
 - 10 am 12 pm
- Findlay CreekClean-up
 - April 20th at Diamond
 Jubilee Park
 - SNC will be onsite with a Shrub Giveaway
 - -10 am 2 pm



Free Tree Pickups



SNC staff and a furry friend at a Free Tree Pickup location, 2023

- SNC will be distributing free seedlings to residents
- Pickups will begin
 April 27th and continue
 until May 12th



Oschmann Forest – Maple Sap Collection



Installing tree spiles in Oschmann Forest
North Dundas

- 525 taps installed in 2024
- 9,625 gallons of sap collected (record year)

First Day of Sap Collection

2019 – March 16

2020 – March 5

2021 – March 12

2022 – March 16

2023 - March 17

2024 – February 26



Oschmann Forest – Maple Sap Collection




Testing for 'Buddy Sap' - March 18, 2024 Oschmann Forest, North Dundas

- 'Buddy Sap' signifies the end of the sap collection season
- Carleton University developing new test kit
 - Replaces bud break, bird calls, mushrooms, smells, tastes, and snake presence



Seasonal Conservation Areas Opening

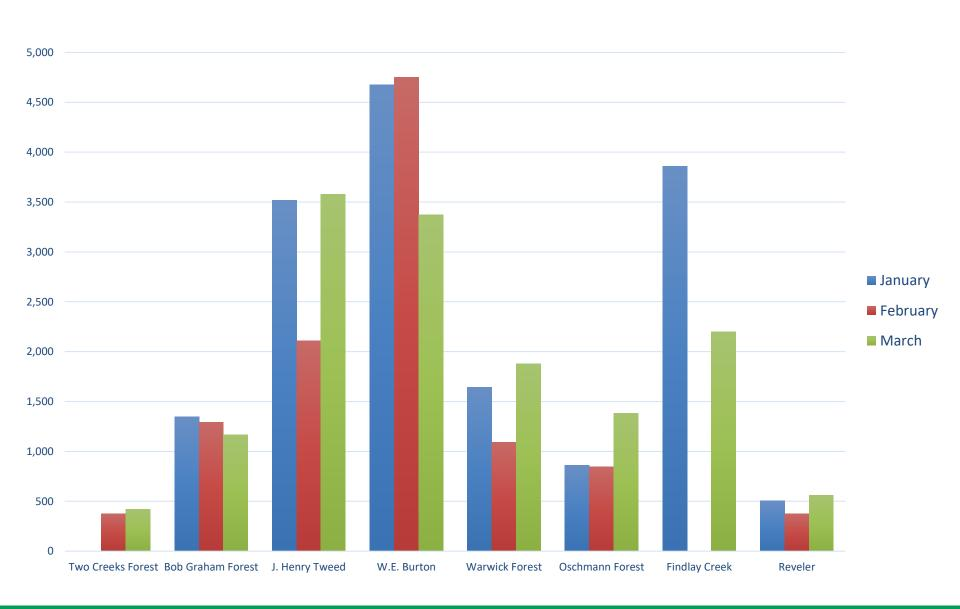


Dock at Cass Bridge, one of SNC's seasonal Conservation Areas

 SNC seasonal parks and boat launches will be open ahead of the May 18th, 2024 long weekend

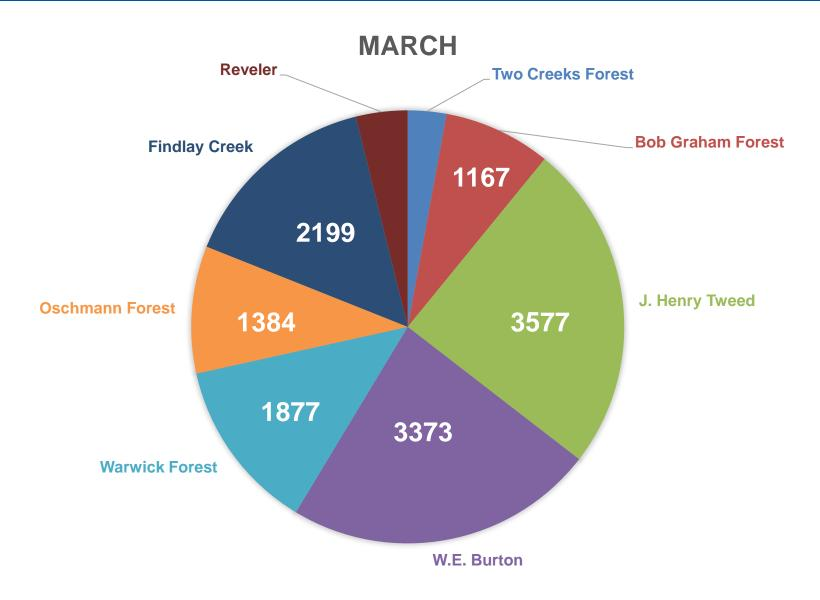


Conservation Area Visitor Stats





Conservation Area Stats





Two Creeks Forest Restoration



Two Creeks Forest Conservation Area, South Dundas

- Water management and trail improvements
- Funding and technical support from Ducks Unlimited Canada



Oak Valley Shoreline Restoration



Oak Valley Shoreline Restoration, Inkerman, Ontario

- Bioengineering and nature-based erosion control
- Improved water access and park upgrades



Flood Forecasting and Warning

Flood Outlook Statement



Chesterville Dam, looking downstream (April 16th)

- The FFW team remains
 vigilante even though there is
 no snow remaining, heavy
 rains can raise water levels
 significantly (106 mm of rain
 last weekend)
- Ottawa river levels are projected to peak today (Thursday) under the 2-year flood extent



Provincial Groundwater Monitoring Network



Damaged PGMN Box, Alfred Bog (April 2024)

- SNC is working with the MECP to repair a damaged site at the Alfred Bog
- New equipment is being ordered for site locations (batteries, loggers etc.) to maintain sites in good order



Sustainable Forest Management



Flagging Species of Concern South Dundas

FOREST CERTIFICATION

2023 Audit Results - Passed Forest Stewardship Council (FSC)


- Forest Management (20 years)
- Ecological Goods & Services (Proposed)

Sustainable Forestry Initiative (SFI)

Forest Management (New)



Natural Asset Management



- Natural assets can provide core municipal services
- O. Reg. 588/17 includes natural infrastructure
- Natural Asset Management
 Plan Guidance document to
 be released April 23



Wetland Regulation Updates



Wetland with 30 m regulated area Russland Road, Russell

- Updates to regulation and Conservation Authorities Act
- Reduced regulated area:
 - Reduced from 120 m to 30 m
 - Regulate activities that would negatively impact the wetland



Wetland Regulation Updates



Locally Significant Wetlands
Dickenson's Creek, Alfred and Plantagenet

- Updates to regulation and Conservation Authorities Act
- Requirement to regulate wetlands consistently across the Province
- Report on policies and mapping in May 2024

Our Local Environment, We're in it Together.

